To The Board of Supervisors of Winnebago County, Wisconsin:

AMENDATORY ORDINANCE 02/004/23

WHEREAS, it is desirable to amend the Zoning Map of the TOWN OF CLAYTON in accordance with the petition of BRET BLICKHAHN and

WHEREAS, said request is in compliance with the adopted Winnebago County Land Use Plan.

NOW, THEREFORE, the County Board of Supervisors of Winnebago County do ordain that the Zoning Ordinance and the Zoning Map of the TOWN OF CLAYTON, be and the same, are amended to provide that the attached described property be changed from the classification of **A-2** (General Agriculture District) of said ordinance, which it now and heretofore had, to the zoned district of **R-1** (Rural Residential District).

AND BE IT FURTHER RESOLVED, by the Winnebago County Board of Supervisors, that the enclosed Ordinance is hereby **ADOPTED** OR **DENIED**.

see attached

County Board Supervisor (Town of Clayton)

PARCEL NO: 006-0816-01-03, 006-0816-001-02; FROM A-2 TO r-1

COUNTY DISCLAIMER:

County Board approval does not include any responsibility for County liability for the legality or effectiveness of the Town Zoning Amendment or the Town Zoning Ordinance.

APPROVED BY WINNEBAGO COUNTY EXECUTIVE THIS _____ DAY OF _____, 2023.

Jon Doemel

County Board Supervisory district 36 - Miller

Y

8

T



112 OTTER AVE., PO BOX 2808 OSHKOSH, WISCONSIN 54903-2808

> OSHKOSH (920) 232-3344 FOX CITIES (920) 727-2880 FAX (920) 232-3347

zoningdepartment@co.winnebago.wi.us

Winnebago County

Zoning Department The Wave of the Future

MEMO FOR P & Z MEETING AGENDA OF FEBRUARY 3, 2023

- TO: Planning & Zoning Committee
- Zoning Administrator FM:



- RE: Review of Town Zoning Change(s)
 - 1. Paul & Jolene Moran Town Zoning Change (Tax ID No(s): 006-0652-03-01 & 006-0652-03-02) - Town of Clayton.

The town zoning change for Paul & Jolene Moran is consistent with Winnebago County's Future Land Use Plan. The Town of Clayton approved the zoning change from A-2 (General Agriculture District) to R-2 (Suburban Residential District) and Winnebago County's future land use plan shows future land use as Residential.

RECOMMENDATION: Approve a motion to forward zone changes to County TE, SZ2 5-0 approved Board for action.

2. Bret Blickhahn - Town Zoning Change (Tax ID No(s) 006-0816-01-03 & 006-0816-01-02) - Town of Clayton.

The town zoning change for Bret Blickhahn is consistent with Winnebago County's Future Land Use Plan. The Town of Clayton approved the zoning change from A-2 (General Agriculture District) to R-1 (Rural Residential District) and Winnebago County's future land use plan shows future land use as Residential.

RECOMMENDATION: Approve a motion to forward zone changes to County Board for action. $TE, MG_2 = 5-6$ approved

3. Kevin & Janna Fischer - Town Zoning Change (Tax ID No(s): 006-0279-01) - Town of Clayton.

The town zoning change for Kevin & Janna Fischer is consistent with Winnebago County's Future Land Use Plan. The Town of Clayton approved the zoning change from A-2 (General Agriculture District) to R-1 (Rural Residential District) and Winnebago County's future land use plan shows future land use as Residential.

RECOMMENDATION: Approve a motion to forward zone change to County Board for action. M6, HM_2 5-0 Approved

 Town of Clayton - Town Zoning Change (Tax ID No(s) 006-0328-03) – Town of Clayton.

The town zoning change for the Town of Clayton is consistent with Winnebago County's Future Land Use Plan. The Town of Clayton approved the zoning change from A-2 (General Agriculture District) to I-1 (Light Industrial District) and Winnebago County's future land use plan shows future land use as Non-Residential.

RECOMMENDATION: Approve a motion to forward zone changes to County Board for action. M6, HM_2 , 5-0 Approved

 Town of Clayton - Town Zoning Change (Tax ID No(s): 006-0340-02-01) – Town of Clayton.

The town zoning change for the Town of Clayton is consistent with Winnebago County's Future Land Use Plan. The Town of Clayton approved the zoning change from A-2 (General Agriculture District) to I-1 (Light Industrial District) and Winnebago County's future land use plan shows future land use as Non-Residential.

RECOMMENDATION: Approve a motion to forward zone change to County Board for action. MG, HM_2 5-0 Approved

6. Cody Robel - Town Zoning Change (Tax ID No(s) 006-0034-01) - Town of Clayton.

The town zoning change for Cody Robel is consistent with Winnebago County's Future Land Use Plan. The Town of Clayton approved the zoning change from R-1 (Rural Residential District) and R-2 (Suburban Residential District) to R-1 (Rural Residential District) and Winnebago County's future land use plan shows future land use as Residential.

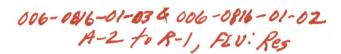
RECOMMENDATION: Approve a motion to forward zone changes to County Board for action. 5Z, HM_z , 5-0 Raprived


V

8

Y

8





Thursday, August 18, 2022

County Zoning Office Attn: Cary A. Rowe 112 Otter Avenue Oshkosh, WI 54901

Re: Town Board approved amendment to the Town's Zoning Code of Ordinances Map.

Mr. Cary A. Rowe:

Enclosed please find the material relative to the following amendment(s) to the Zoning Code of Ordinances, Zoning Map in the Town of Clayton:

A Re-zoning Application submitted by Bret Blickhahn, 4362 Rocky Road, Oshkosh, WI 54904, for property owned by Bret Blickhahn, 4362 Rocky Road, Oshkosh, WI 54904 and located at 7379 Jensen Road, Oshkosh, WI 54904, specifically described as Tax Id # 006-0816-01, Lots 2 & 3 of proposed CSM, being part of the Northwest ¼ of the Southeast ¼ of Section 32, Town 20 North, Range 16 East, Town of Clayton, County of Winnebago, State of Wisconsin to re-zone Lots 2 & 3 of the proposed CSM from A-2 (General Agriculture District) to R-1 (Rural Residential District).

Should you have any questions relative to this request please feel free to call or e-mail me.

Sincerely,

Tori Straw Town Administrator

CC County Clerk, Sue Ertmer

WINNEBAGO COUNTY CERTIFIED SURVEY MAP NO.

Sheet 1 of 3 A PART OF THE NW.1/4 OF THE SE.1/4 OF SECTION 32, T.20N., R.16E. TOWN OF CLAYTON, WINNEBAGO COUNTY, WISCONSIN. SURVEY FOR: Bret Blickhahn **Town Notes** 4362 Rocky Road (S 89*11*52* W 2534.40) S 89*38*15* W 2634.14 North Line of the SE 1/4 Section 32, T.20N , R 16E Oshkosh, Wi 54904 THE LOTS CREATED ON THIS CERTIFIED SURVEY MAP ARE ADJACENT TO PROPERTIES THAT, AS OF Center of Section 32, T.20N., R.16E Berntsen Monument THIS DOCUMENT, ARE BEING USED FOR AGRICULTURAL PURPOSES SOME INDIVIDUALS ----East & Corner of Section 32, T.20N., R.16E BELIEVE THAT THE ACTIVITIES ASSOCIATED WITH S 01"16'36" (N 01"42'32" THE AGRICULTURAL USE CONSTITUTE A NUISANCE Survey Nail Found OR CONFLICT WITH THE QUIET ENJOYMENT OF S S 73*40'38 THEIR PROPERTY. THIS STATEMENT IS INTENDED TO IN 15-54/38-E 159.78) 0 1 ≤ m AGRICULTURAL ACTIVITIES MAY EXIST ON THE 281 ADJACENT PROPERTIES. 05 -LEGEND-N 89°37'56" E 594.84 SECTION CORNER (N 89°11'52" E 594.66") 3/4" X 18" DIA. IRON REBAR SET, WEIGHING NOT 6/6 0 LESS THAN 1.5 LBS PER LINEAR FOOT 1 1/4" IRON PIPE FOUND 155.02 B 0 1" IRON ROD FOUND (100') = RECORDED DATA 455.001. LOT 1 N 16-1922- E 5.84 Acres **Curve Data** 254398 Sq. Ft. Road Curve 1-2 Radius = 852.00' (852.00') Arc Distance = 550.98' (551.30') S 01"16"36" E 2667.56" West Line of the SE. 1/4 of Seption 32, T.20N nsen n Central Angle = 37°03'10" (37'04'45") Z N 89°37'56" E 192.07 101°16'36" W Chord = S. 34°50'57"W. 541.43'(S. 34°25'06"W 541 80') Tangent Bearings S 53°22'31" W N.16°19'22" E. 15.3 LOT 2 1.00 Acres Curve 2-3 Radius = 327.00' (327.00') 43568 Sq.Ft. 860.33') N 859 Arc Distance = 78.27' (75.41') 6/6 (1) Central Angle = 13°42'54" (13' 44'16") 32.0 Barn 30 6 Chord = S.46"31'05"W. 78.09'(S.46"05"20"W 78.22") 87 Tangent Bearings S 53°22'31" W Iron Rod Found 0.38' North and 0.31' East S 39"39'38" W Curve Lot 3 Radius = 852.00' Arc Distance = 375.91' Central Angle = 25'16' 47" Chord = S.40°44'08"W 372.87' Tangent Bearings S 53'22'31" W Curve Lot 2 Radius = 852.00' Arc Distance = 175.07' Central Angle = 11°46' 23" Chord = S.22°12'33" W 174.76' 70 S #9*37'56" W 387.59 a . 16E LOT 3 1.88 Acres Tangent Bearings S 28°05'45" W N.16°19'22" E. Tanks 81806 Sq. Ft S 28°05'45" W 100,000 ROOT 00 Road (2 ALL BEARINGS REFERENCED TO THE WINNEBAGO COUNTY COORDINATE SYSTEM N 01-16'36" V n Rod Found 0.15' South and 0.75' East 5 2 1526.47 South ‡ Corner of Section 32, T.20N., R.16E Survey Nail Found DATED THE DAY OF . 2022 0 200 400 WISCONSIN REGISTERED LAND SURVEYOR S-1599 LAWRENCE C. KRIESCHER L.C.KRIESCHER AND ASSOCIATES LLC PROJECT NO. 2021-02-01 FILE NO. BLICKHAHN.DWG 5251 GRANDVIEW ROAD NOTEBOOK: 24 PAGE: 8 BOUNDARY SURVEY **LARSEN, WI 54947** 8 DWG. NO. L- 556

920-836-3576

1

LAND DESIGN

THIS INSTRUMENT DRAFTED BY L.C. KRIESCHER S-1599

Town of Clayton RE-ZONING APPLICATION

Mail: 8348 County Road T – Larsen, WI 54947 Phone – 920-836-2007 Fax – 920-836-2026 Email – tocadmin@new.rr.com	
Property Owner(s): BRET BLICKHAHH	
Address/Zip: 4362 ROCK/ RD. OSHKOSH, WI 54964	
Phone: Fax: E-Mail:	
Applicant: LAWZEHCE C. KRIESCHER	
Check: Architect Engineer Surveyor X Attorney Agent Owner	
Address/City/Zip: 5251 Corendovicu RD.	
Phone: 970-836-3576 Fax: E-Mail: LARRYKRIESCHERCOUTLOOK.C	600
* Describe the reason for the Re-Zoning: Lors 2 53 ARE UNDER the 5.0 ACRES	
CUT-OFF TO REMAIN IN A-Z AGE ZONING there Fore A ZCHING	
CHANGE TO R.I RESIDENTIALIS REQUIRED PER TOWN ZOWING REGULATIONS	2
Re-Zoning Specifics:	
No. of Lots: 2 Total Acreage: 2.88 Tax Key No.: 006-0816-01	
Legal Description: PART of the NW. 14 of the SE. 14 SECTION 32, T. ZOH. P. 16E.	
Current Zoning: AZ AGRICULTURE	

I certify that the attached drawings are to the best of my knowledge complete and drawn in accordance with all Town of Clayton codes.

1

	For Town l	Use Only	
1	Fee (see Fee S		
Fee: <u>300</u> Check #	Receipt _	9.126	Date Leller 27
Date Received Complete	Ву		App. No
Review Meetings – Plan Comm		Town B	Board
Newspaper Publication Dates	&		Posting Date
300' Neighborhood Notice Distribution	on		
Re-Zoning is: Approved		Denied	
Comments			

Notes: 1. Please notify utility companies regarding your proposed development. 2. A Re-Zoning approval does not constitute approval of a building permit or any required approval of a highway connection permit. 3. A Re-Zoning Application & Fee must be submitted 20 working days prior to meeting.

Rev 03-2018

8/7/22, 11:58 AM

Winnebago County WI Parcel Report

To print, click the disk icon below -> then PDF

1 1 of 1 / / >

Find | Next 🛃 - 🤹

				-		
Parcel Profile Report for 006081601						
Real Estate F	Property & Tax In	formation				Interactive Map
This tax inform	ation was compiled	on THURSDA	Y, AUGUST 4, 2022			More Details
Mailing Address:			Owner(s):			Tax Parcel Number:
BLICKHAHN, E 4362 ROCKY R OSHKOSH WI	D		BLICKHAHN,	BRET		006081601
Tax District:						Acres:
006-TOWN (OF CLAYTON					8.72
School District: 6608-WINNE	ECONNE COMMU	JNITY SCHO	OL DISTRICT			Interactive Map
Assessed Values	3				More	Assessment Details
Land:			Improvements:			Total:
\$69,800			\$119,000			\$188,800
PT NW SE C	COM 1526.65 FT I	N OF S1/4 C	tion, see recorded docur OR POB N 860.33 I BEG N49DG19W	FT E 594.88 FT T	0 WL ROAD S\ B 8.72 A.	Document Number: WLY 1862178
Site Address(es)						
7379 JENSE	EN RD		OSHKOSH	WI 54904		
Public Land	Survey System (PLSS) Inform	mation			Interactive Map
Physical Location	n(s):					("
NW 1/4, SE	1/4 of Section 32	2, T.20N R.	16E., TOWN OF CI	LAYTON		
General Zon	ing Information					
District: D	escription:		Jurisdiction:			
A-2	GENERAL AGRIO	CULTURE	WINNEB	AGO COUNTY		Interactive Map
Extraterritorial:			Shoreland:	-		
NONE				A PORTION OF T		Y IS Interactive Map
Navigable St	ream and Surfac	e Water Dra	inage Information			Interactive Map
Classification:			Source:	Type:	S	urface Water Drainage Dist:
NAVIGABLE	PERMANENT (UN	ICHECKED)	USGS QUAD MAR			NONE
Airport Zonir	ng and Height Li	mitation Info	ormation			
Airport:			District(s):	Elevation Range:	Height Limitatio	n(s): Building Height:
NONE			-	794 - 828	NONE	
County Floodplain and FEMA Special Flood Harazard Area (SFHA) Information						
County District		SFHA Zone:	SFHA Zone Type:		FIRM Panel:	Map Effective Date:
NONE		ZONE X	OUTSIDE FLOOD	PLAIN	55139C0100E	MARCH 17, 2003
Wisconsin W	etland Inventory	Information	1			Interactive Map
Area Code: Are						Source:
NONE						

https://wcgis3.co.winnebago.wi.us/report/?taxkeyid=006081601

8/7/22, 11:58 AM

Winnebago County WI Parcel Report


County Use: AGRICULTURAL AND RURAL	Municipal Planning Authority: TOWN OF CLAYTON	Municipal Use:		
ENVIRONMENTAL		AGRICULTURE/RI		DENTIAL
LIVINONMENTAL	TOWN OF CLAYTON	OPEN WATER/PO		
RESIDENTIAL	TOWN OF CLAYTON	RESIDENTIAL - SI FAMILY	NGLE AND	TWO
Elevation Information (NAVD88	, US Survey Feet)		Inter	active Map
Range:	Elevation Change:	Average:	Inton	active map
794 - 828	34	811		
Soil Survey Information				
con curvey momation			Inter	active Ma
Symbol: Name:		Drainage Class:	Farmland Class:	Hydrologic Group:
CeB Casco loam, 2 to 6 pe	ercent slopes	Somewhat excessively drained	111	В
	, 2 to 8 percent slopes	Moderately well drained	III	C/D
Pg Pits, gravel			VIII	
Election Information				
Туре:		District:		
WINNEBAGO COUNTY BOARD	O OF SUPERVISORS	36	Voting 9	Ward:
Supervisor:		Polling Place:	-	
HOWARD MILLER		CLAYTON MUNICIPAL E 8348 COUNTY RD. T	BUILDING	
2010 United States Census Bur	ea Information			
State and County FIPS code(s):	Tract:	Block:	Total	opulation:
55 139	002300	1099	24	spolation.
listorical Photography Informa	tion			
Flight Year: File Name:				
1941 <u>AIW-1B-179-</u>	41.tif			
1957 <u>AIW-1T-146-</u>	57.tif			
1975 <u>2016-75.tif</u>				
1981 <u>G-4-81,tif</u>				
ipecial Casing Area Requireme			ſ	Casing Ma
opecial well casing depth area	for Winnehago County - effecti	Va October 1 2004		

Special well casing depth area for Winnebago County - effective October 1, 2004


This report was created for use by the Winnebago County Geographic Information System project. Any other use/application of this information is the responsibility of the user and such use/application is at their own risk. Winnebago County disclaims all flability regarding filness of the information for any use other than Winnebago County business. More Details

Page 1 of 1 8/7/2022 11:57:47 AM

Shoreland Area Site Map



Shoreland Type		Navigable Waterways		
	300' Buffer		Navigable - Permanent (unchecked)	
	1000' Buffer		Navigable - Intermittent (unchecked)	
	Extended by Floodplain	÷.	Navigable - Stream (unchecked)	
	Shoreland Boundary		Navigable - Permanent (checked)	
	Tax Parcels		Navigable - Intermittent (checked)	



Winnebago County GIS, Imagery Date: April 2020

Winnebago County GIS Winnebago County GIS | Imagery Date: April 2020 | Hydrology Site Map



Navigable Waterways

A Dammed pond

Navigable - Permanent (unchecked)


Winnebago County GIS Imagery Date: April 2020 | Winnebago County GIS |

006-0816-01



Adjacent Counties	Navigable - Permanent (checked)
Lakes, Ponds and Rivers	Navigable - Intermittent (checked)
Navigable Waterways	Navigable - Stream (checked)
Navigable - Permanent (u	Tax Parcel Boundary
Navigable - Intermittent (
Navigable - Stream (unch	

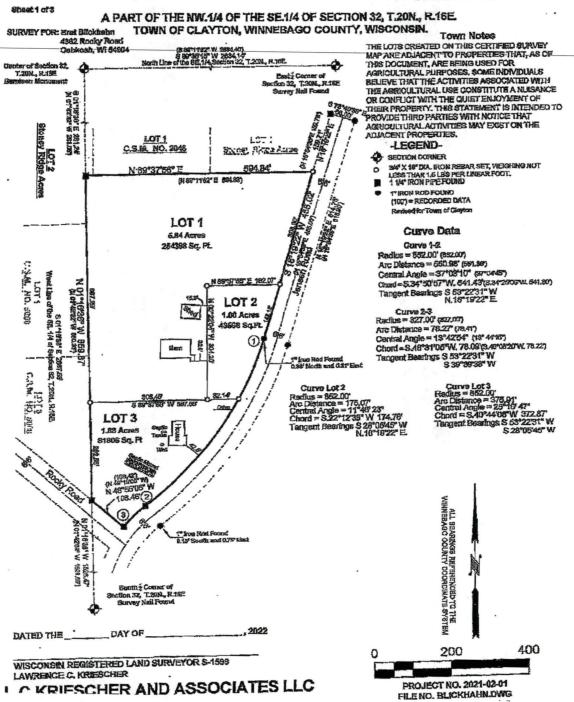
Municipal Boundary



Winnebago County GIS, Imagery Date. April 2020

Winnebago County GIS Winnebago County GIS | Imagery Date: April 2020 | STATE OF WISCONSIN) SS

WINNEBAGO COUNTY CERTIFIED SURVEY MAP NO.



WINNEBAGO COUNTY CERTIFIED SURVEY MAP NO.

Sheet3 of 3

A PART OF THE NW.1/4 OF THE SE 1/4 OF SECTION 32, T.20N., R.16E. TOWN OF CLAYTON, WINNEBAGO COUNTY, WISCONSIN.

TOWN BOARD APPROVAL:

THIS CERTIFIED SURVEY MAP HAS BEEN REVIEWED AND APPROVED BY THE TOWN BOARD OF THE TOWN OF CLAYTON, WINNEBAGO COUNTY, WISCONSIN.

DATED

TOWN BOARD REPRESENTATIVE

CERTIFICATE OF TOWN TREASURER:

L BEING DULY ELECTED, QUALLIFIED AND ACTING TOWN TREASURER OF THE TOWN OF CLAYTON, DO HEREBY CERTIFY THAT IN ACCORDANCE WITH THE RECORDS IN MY OFFICE SHOW NO UNPAID TAXES SPECIAL ASSESSMENTS AS OF AFFECTING THE LANDS INCLUDED IN THIS CERTIFIED SURVEY MAP.

DATED

TOWN TREASURER

WINNEBAGO COUNTY PLANNING AND ZONING COMMITTEE:

A PART OF THE NW.1/4 OF THE SE, 1/4 OF SECTION 32, T.20N., R.16E, TOWN OF CLAYTON, WINNEBAGO COUNTY, WISCONSIN, IS HEREBY APPROVED

DATE

BY: AUTHORIZED REPRESENTATIVE

COUNTY TREASURER'S CERTIFICATE:

I, BEING DULY ELECTED, QUALIFIED AND ACTING TREASURER OF THE COUNTY OF WINNEBAGO, DO HERBY CERTIFY THAT THE RECORDS IN MY OFFICE SHOW NO UNREDEEMED TAX SALES AND NO UNPAID TAXES OR SPECIAL ASSESSMENTS OF AFFECTING THE LANDS INCLUDED IN THIS CERTIFIED SURVEY.

DATED

COUNTY TREASURER

APPROVED 9/7/22

TOWN OF CLAYTON Board of Supervisors Meeting Minutes Wednesday, August 17, 2022 7:00 P.M. Town Meeting Room, 8348 County Road T, Larsen, WI 54947

I.	Call to Order: Town Board Chair Geise called the	meeting to order at 7:00 p.m.
	A. Pledge of Allegiance	
	B. Verification of Notice	
	C. Meeting Roll	
	a. Board of Supervisors	
	Chair Geise	PRESENT
	Supervisor Lettau	PRESENT
	Supervisor Grundman	PRESENT
	Supervisor Reif	EXCUSED
	Supervisor Christianson	PRESENT
	b. Staff	
	Administrator Straw	PRESENT
	Clerk Faust-Kubale	PRESENT
	Engineer Hamblin	PRESENT
	Town Attorney LaFrombois	ARRIVED 7:24 PM

II. Public Hearing(s) and/or Public Information Meeting(s):

A. No Public Hearings.

III. Approval of Minutes:

A. Approval of the Minutes of the Wednesday, August 3, 2022 Town Board Meeting.

MOTION:

Motion made by unanimous consent to approve the August 3, 2022 Meeting Minutes as presented.

Motion carried.

IV. Open Forum – Town-related matters not on the agenda: NONE

V. Correspondence:

- A. Distribution of the August 9, 2022 Neenah Public Library Board Meeting Minutes.
- B. Distribution of the July/August 2022 Boardman and Clark Municipal Law Newsletter.
 - Chair Geise noted that in the newsletter it was reported that the WI Supreme Court ruled election drop boxes to be illegal and ballots need to be mailed or dropped off by the voter.

- VI. Discussion Items (No action will be taken):
 - A. County Supervisor Report NONE
 - B. Winnebago County Sheriff's Department: Public Concerns and Issues NONE
 - C. Department of Public Safety NONE
 - D. Larsen/Winchester Sanitary District NONE
 - E. Administration Comments
 - Chair Geise reported there was a second meeting regarding the Winneconne Joint Municipal Court. At that meeting, the Town Chairs present discussed the possibility of sharing a Code Enforcement Officer and are planning to set another meeting with Village of Winneconne in the next few weeks to continue discussions.
 - Chair Geise also noted in response to comments made at the Public Hearings at the last Town Board meeting, that the 2020 Census estimate numbers show the Town has had an increase in population of 46 persons and is second in size only to Town of Algoma. Chair Geise hoped that these facts would help correct the assertions made residents are leaving the Town because of taxes.
 - Administrator Straw also reminded that the Fire Department Touch A Truck event is this weekend and encouraged all to attend.
- VII. The Operator Licenses Issued by the Town Clerk:
 - A. New:
 - a. Mary Meyer
 - B. Renewal:
 - a. None
- VIII. Business referred by the Plan Commission:
 - A. Plan Commission review and recommendation on the Conditional Use Application submitted by Robert Ketter & Mary Platt for property located at 2682 Megan Way, Neenah, WI 54956, specifically described as Tax ID #006-1526, Breaker Ridge Plat Lot 37 and being part of the Northeast ¼ of the Northwest ¼ and the Northwest ¼ of the Northeast ¼ of Section 25, Town 20 North, Range 16 East, Town of Clayton, County of Winnebago, State of Wisconsin. The Conditional Use Application is Short-term Rental of their Single-Family Primary Residence.
 - Chair Knapinski noted this item did have a Public Hearing, and after discussion by the Commissioners, was tabled.
 - B. Plan Commission review and recommendation on the Conditional Use Application submitted by Joe & Christy Pitsch for property located at 3620 Park Lane Dr., Neenah, WI 54956, specifically described as Tax ID # 006-1174, being part of the Southwest ¼ of the Northwest ¼ of Section 10, Town 20 North, Range 16 East, Town of Clayton, County of Winnebago, State of Wisconsin. The Conditional Use Application is for Backyard Chickens.
 - Chair Knapinski noted the Commissioners recommended approval of this item and the owners were amenable to all conditions.

August 17, 2022 Town of Clayton, Town Board Meeting

- C. Plan Commission review and recommendation on a Re-zoning Application submitted by Bret Blickhahn, 4362 Rocky Road, Oshkosh, WI 54904, for property owned by Bret Blickhahn, 4362 Rocky Road, Oshkosh, WI 54904 and located at 7379 Jensen Road, Oshkosh, WI 54904, specifically described as Tax Id # 006-0816-01, Lots 2 & 3 of proposed CSM, being part of the Northwest ¼ of the Southeast ¼ of Section 32, Town 20 North, Range 16 East, Town of Clayton, County of Winnebago, State of Wisconsin. The Re-zoning is from A-2 (General Agriculture District) to R-1 (Rural Residential District).
 - Chair Knapinski reminded the Board that the CSM was approved last month, and the re-zone application was required because Lots 2 & 3 of the CSM are under the 5-acre minimum.
- D. Plan Commission review and recommendation on a Certified Survey Map Review Application submitted by Paul & Jolene Moran, 2741 Holiday Ct., Neenah, WI 54956, for property located at 2741 Holiday Ct., Neenah, WI 54956, specifically described as Tax ID # 006-0652-03, Lot 3 of CSM 3396, being part of the Southeast ¼ of the Southwest ¼ of Section 25, Town 20 North, Range 16 East, Town of Clayton, County of Winnebago, State of Wisconsin.
 - Chair Knapinski noted that this CSM is to subdivide a large lot and it is at the end of a cul-de-sac. Chair Knapinski noted there was some concern over the narrow drive on the new parcel, but it does meet the requirements so the Commission recommends approval.
- E. Plan Commission review and recommendation on a Re-zoning application submitted by Paul & Jolene Moran, 2741 Holiday Ct., Neenah, WI 54956, for property located at 2741 Holiday Ct., Neenah, WI 54956, specifically described as Tax ID # 006-0652-03, Lot 3 of CSM 3396, being part of the Southeast ¼ of the Southwest ¼ of Section 25, Town 20 North, Range 16 East, Town of Clayton, County of Winnebago, State of Wisconsin. The re-zoning of this lot from A-2 (General Agriculture District) to R-2 (Suburban Residential District).
 - Chair Knapinski noted this corresponds with the CSM in item D and the application is required as the new lot is under the 5-acre minimum.
- F. Plan Commission review and recommendation on a Sign Review Application submitted by Fox Cities Sign, 1125D Tuckaway Ln, Menasha, WI 54952 for property owned by Dale Mart, LLC, 8510 State Road 76, Neenah, WI 54956, specifically described as Tax ID 006-0361, being part of the Southwest ¼ of the Southwest ¼ of Section 13, Town 20 North, Range 16 East, Town of Clayton, County of Winnebago, State of Wisconsin.
 - Chair Knapinski noted this item was tabled by the Commissioners due to some confusion over the sign and conflicting applications received.
- G. Plan Commission review and recommendation on a Sign Review Application submitted by Nicolet Lumber Company, 4050 Nicolet Drive, Green Bay, WI 54311 for property owned by Premier Clayton, LLC, 9105-9121 Clayton Ave, Neenah, WI 54956, specifically described as Tax ID 006-0329, being part of the Southeast ¼ of the Northeast ¼ of Section 12, Town 20 North, Range 16 East, Town of Clayton, County of Winnebago, State of Wisconsin.

- Chair Knapinski noted this is for an entry sign to the new apartment complex, and the condition added by the Commissioners was that it be added at least 10 feet off the Right of Way which the builders have assured it will be.
- H. Plan Commission review and recommendation on appointing members to an Ad Hoc Committee to review/update/recreate the Town's Site Plan Review Procedures and Requirements.
 - Chair Knapinski noted the list was approved with Commissioner Haskell volunteering to be the Commission representative for this committee. Administrator Straw clarified no Board action is needed on this item.
- I. Plan Commission review and discussion on Farm-Raised Fish/Fish Farming in the Suburban Residential (R-2) District.
 - Chair Knapinski noted this request came about because a resident has a pond and wanted to stock fish for private use and there was no other category that was applicable.
 - Chair Geise asked if this would be similar to a koi pond, and Engineer Hamblin noted that those would be technically considered landscaping.
- IX. Business referred by the Parks & Trails Committee:
 - A. Parks & Trails review and discussion of a future location for the addition of Pickle Ball Court(s).
 - Chair Geise noted this was a discussion only item and no recommendations are before the Board.
 - B. Parks & Trails review and discussion to update Part 3 of the Town of Clayton Comprehensive Plan: "Park and Open Space Plan 2016-2020".
 - Chair Geise noted this was a discussion only item and no recommendations are before the Board.

X. Business:

A. <u>Discussion/Action</u>: Town Board review and consideration of the Conditional Use Application submitted by Joe & Christy Pitsch for property located at 3620 Park Lane Dr., Neenah, WI 54956, specifically described as Tax ID # 006-1174, being part of the Southwest ¼ of the Northwest ¼ of Section 10, Town 20 North, Range 16 East, Town of Clayton, County of Winnebago, State of Wisconsin. The Conditional Use Application is for Backyard Chickens.

The Board received in the Plan Commission Meeting Packets, the review material and the minutes from the Plan Commission Meeting. The Plan Commission did recommend approval.

MOTION:

Motion made by unanimous consent to approve the Conditional Use Application submitted by Joe & Christy Pitsch for property located at 3620 Park Lane Dr., Neenah, WI 54956,

specifically described as Tax ID # 006-1174, being part of the Southwest ¼ of the Northwest ¼ of Section 10, Town 20 North, Range 16 East, Town of Clayton, County of Winnebago, State of Wisconsin for backyard chickens with all Staff and Plan Commission recommendations.

Motion carried.

B. <u>Discussion/Action</u>: Town Board review and consideration of a Re-zoning Application submitted by Bret Blickhahn, 4362 Rocky Road, Oshkosh, WI 54904, for property owned by Bret Blickhahn, 4362 Rocky Road, Oshkosh, WI 54904 and located at 7379 Jensen Road, Oshkosh, WI 54904, specifically described as Tax Id # 006-0816-01, Lots 2 & 3 of proposed CSM, being part of the Northwest ¼ of the Southeast ¼ of Section 32, Town 20 North, Range 16 East, Town of Clayton, County of Winnebago, State of Wisconsin. The Re-zoning is from A-2 (General Agriculture District) to R-1 (Rural Residential District).

The Board received in the Plan Commission Meeting Packets, the review material and the minutes from the Plan Commission Meeting. The Plan Commission did recommend approval.

MOTION:

Motion made by unanimous consent to approve the Re-zoning Application submitted by Bret Blickhahn, 4362 Rocky Road, Oshkosh, WI 54904, for property owned by Bret Blickhahn, 4362 Rocky Road, Oshkosh, WI 54904 and located at 7379 Jensen Road, Oshkosh, WI 54904, specifically described as Tax Id # 006-0816-01, Lots 2 & 3 of proposed CSM, being part of the Northwest ¼ of the Southeast ¼ of Section 32, Town 20 North, Range 16 East, Town of Clayton, County of Winnebago, State of Wisconsin to re-zone Lots 2 & 3 of the proposed CSM from A-2 (General Agriculture District) to R-1 (Rural Residential District.

Motion carried.

C. <u>Discussion/Action</u>: Town Board review and consideration of a Certified Survey Map Review Application submitted by Paul & Jolene Moran, 2741 Holiday Ct., Neenah, WI 54956, for property located at 2741 Holiday Ct., Neenah, WI 54956, specifically described as Tax ID # 006-0652-03, Lot 3 of CSM 3396, being part of the Southeast ¼ of the Southwest ¼ of Section 25, Town 20 North, Range 16 East, Town of Clayton, County of Winnebago, State of Wisconsin.

The Board received in the Plan Commission Meeting Packets, the review material and the minutes from the Plan Commission Meeting. The Plan Commission did recommend approval.

MOTION:

Motion made by unanimous consent to approve the Certified Survey Map Review Application submitted by Paul & Jolene Moran, 2741 Holiday Ct., Neenah, WI 54956, for property located at 2741 Holiday Ct., Neenah, WI 54956, specifically described as Tax ID # 006-0652-03, Lot 3 of CSM 3396, being part of the Southeast ¼ of the Southwest ¼ of Section 25, Town 20 North, Range 16 East, Town of Clayton, County of Winnebago, State of Wisconsin with all Staff and Plan Commission recommendations.

Motion carried.

D. <u>Discussion/Action</u>: Town Board review and consideration of a Re-zoning application submitted by Paul & Jolene Moran, 2741 Holiday Ct., Neenah, WI 54956, for property located at 2741 Holiday Ct., Neenah, WI 54956, specifically described as Tax ID # 006-0652-03, Lot 3 of CSM 3396, being part of the Southeast ¼ of the Southwest ¼ of Section 25, Town 20 North, Range 16 East, Town of Clayton, County of Winnebago, State of Wisconsin. The re-zoning of this lot from A-2 (General Agriculture District) to R-2 (Suburban Residential District).

The Board received in the Plan Commission Meeting Packets, the review material and the minutes from the Plan Commission Meeting. The Plan Commission did recommend approval.

MOTION:

Motion made by unanimous consent to approve the Re-zoning application submitted by Paul & Jolene Moran, 2741 Holiday Ct., Neenah, WI 54956, for property located at 2741 Holiday Ct., Neenah, WI 54956, specifically described as Tax ID # 006-0652-03, Lot 3 of CSM 3396, being part of the Southeast ¼ of the Southwest ¼ of Section 25, Town 20 North, Range 16 East, Town of Clayton, County of Winnebago, State of Wisconsin to re-zone Lot 2 of the proposed CSM from A-2 (General Agriculture District) to R-2 (Suburban Residential District).

Motion carried.

E. <u>Discussion/Action</u>: Town Board review and consideration of a Sign Review Application submitted by Nicolet Lumber Company, 4050 Nicolet Drive, Green Bay, WI 54311 for property owned by Premier Clayton, LLC, 9105-9121 Clayton Ave, Neenah, WI 54956, specifically described as Tax ID 006-0329, being part of the Southeast ¼ of the Northeast ¼ of Section 12, Town 20 North, Range 16 East, Town of Clayton, County of Winnebago, State of Wisconsin.

The Board received in the Plan Commission Meeting Packets, the review material and the minutes from the Plan Commission Meeting. The Plan Commission did recommend approval.

MOTION:

Motion made by unanimous consent to approve the Sign Review Application submitted by Nicolet Lumber Company, 4050 Nicolet Drive, Green Bay, WI 54311 for property owned by Premier Clayton, LLC, 9105-9121 Clayton Ave, Neenah, WI 54956, specifically described as Tax ID 006-0329, being part of the Southeast ¼ of the Northeast ¼ of Section 12, Town 20 North, Range 16 East, Town of Clayton, County of Winnebago, State of Wisconsin.

Motion carried.

F. <u>Discussion/Action</u>: Town Board review and consideration of Resolution 2022-015 A Resolution Authorizing a Referendum for the Town of Clayton to Allow the Town to Exceed the State Imposed Levy Limit beginning with the 2022 Levy (Collected in 2023).

The Board reviewed a copy of Resolution 2022-015. The Town Board held the Public Hearing for this item at the August 03, 2022 Board Meeting. At the Public Hearing, the residents that were in attendance expressed their desire to not have a Police Officer at this time. However, they did express a desire to allow the Board to exceed the Levy Limit based on the need for additional staff.

Because the Resolution was based on exceeding the Levy Limit with the full \$250,000.00, the Administration respectfully requested the Board table approving the Resolution until the Staff could correct it with the appropriate numbers and language.

The numbers, calculations, and language has been corrected with the \$100,000.00 increase in the levy, as agreed upon by the electors present at the Public Hearing.

• Chair Geise noted that the public comment coming out of the Public Hearing was taken into consideration in revising the Resolution to reflect only the need for additional staff, and thanked the residents that participated. Chair Geise questioned if the action needed to state the dollar amount of the Resolution and Attorney LaFrombois did not feel it needed to be expressly called out since it is in the Resolution document.

MOTION:

Motion by: Supervisor Grundman Second by: Supervisor Christianson

Motion made to approve the Resolution 2022-015 A Resolution Authorizing a Referendum for the Town of Clayton to Allow the Town to Exceed the State Imposed Levy Limit beginning with the 2022 Levy (collected in 2022/2023) and direct staff to provide the County Clerk a certified copy to ensure the referendum question will be placed on the November 8, 2022 election ballot for all wards within the Town.

ROLL CALL:

Supervisor Lettau	Aye
Supervisor Grundman	Aye
Chair Geise	Aye

Supervisor Christianson

Motion carried 4-0.

G. <u>Discussion/Action</u>: Town Board review and consideration of a Continuing Disclosure Master Agreement for Ehlers, Inc., N21W23350 Ridgeview Pkwy, Waukesha, WI 53188 to engage their services for Municipal Debt Issuance and Management.

Aye

The Board reviewed will a copy of the Continuing Disclosure Master Agreement with Ehlers to engage their services for Municipal Debt Issuance and Management.

Brian Roemer, Municipal Advisor, with Ehlers will be at the meeting to introduce himself and Ehlers to the Board. The Town's previous Financial Advisor, Jeff Belongia, will no longer be working with the Town. The Staff and Administration have not been pleased with Mr. Belongia's approach to Municipal General Obligation Debt. Mr. Belongia and the previous Administration, has placed the Town in a precarious position with GO Debt.

With the help of Ms. Ginny Hinz, the Town's Financial Advisor, and the help of Ehlers, the Administration and Staff have been working on a financial plan that will enable the Town to grow without putting the Town into financial situation that cannot be reversed.

- Chair Geise noted that the previous firm was not doing a good job for the Town and now looking to make a change.
- Lisa Tuchatoski, representing Ehlers, noted that the firm is a financial advisor for municipalities and would have a fiduciary duty to the Town if they are contracted.
- Brian Roemer spoke that Ehlers is certified to opine on debt and issuance of debt and is the only independent firm and represents many towns throughout the state. Mr. Roemer noted that the main focuses they are proposing for the Town are for issuance, management, and continuing disclosure & arbitrage. Mr. Roemer also noted the firm can help with reporting requirements.
- Supervisor Grundman asked where they are based and Mr. Roemer replied Waukesha but travel throughout the state and have other clients in Winnebago County as well.
- Chair Geise asked if this will be replacing the current Financial Advisor Ginny Hinz and Administrator Straw noted they will be working in conjunction as Ms. Hinz cannot provide some of the services that Ehlers does and they would be filling those gaps.

MOTION:

Motion made by unanimous consent to approve the Continuing Disclosure Master Agreement for Ehlers, Inc. to engage their services for Municipal Debt Issuance and Management and direct Staff to sign the agreement and return the signed document to the appropriate persons.

Motion carried.

H. <u>Discussion/Action</u>: Town Board review and consideration of appointing Rob Ketter to Plan Commission for the remainder of Brian White's 3-year term ending April 30, 2025. Brian White expressed his desire to leave the Plan Commission with the caveat that he would remain a Commissioner until his replacement could be found.

Brian served as a Commissioner from May 1, 2019 until present and has served the Plan Commission well. We will be sorry to see him go, but welcome Mr. Ketter.

• Chair Geise asked how long Mr. Ketter has been a resident of the Town, and Mr. Ketter replied about a year. Chair Geise expressed his thanks for becoming more involved with the Town.

MOTION:

Motion made by unanimous consent to appoint Rob Ketter to the Plan Commission for the remainder of Brian White's 3-year term ending April 20, 2025 and direct staff to notify the appropriate personnel of the change.

Motion carried.

I. <u>Discussion/Action</u>: Town Board review and consideration of Clayton Fire Rescue Standard Operating Policy Staff Vehicle Use.

The Board reviewed a copy of Clayton Fire Rescue Standard Operating Policy Staff Vehicle Use. For the past several months, there have been reports that the Department of Public Safety Vehicle has been used for personal use, rather than Town Business.

The Administration and Staff spoke with the Town Chair regarding this matter and resolved to create a policy for the use of Command 43, so that when reports come in, the policy can be referred to.

MOTION:

Motion made by unanimous consent to approve the Clayton Fire Rescue Standard Operating Policy: Staff Vehicle.

Motion carried.

J. <u>Discussion/Action</u>: Town Board review and consideration of consideration of the Town Administrator Contract for the remainder of CY 2022 through December 2023.

The Board reviewed a copy of the Town Administrator Contract and background check for Kelly Wisnefske. As approved at the August 3, 2022 Board meeting, Kelly will be starting as the Town Administrator on September 6, 2022 with Tori taking on the role of Interim Treasurer until a Treasurer can be found. At that time, Tori will be training new office staff for the remainder of her contract.

The Contract contains all items agreed upon by the Board during the deliberation on Friday, July 29, 2022.

MOTION:

Motion made by unanimous consent to approve the Town Administrator Contract for the remainder of CY 2022 through December 2023 with an official start date for Ms. Wisnefske of September 6, 2022.

Motion carried.

K. <u>Discussion/Action</u>: Town Board review and consideration of the Agreement for Professional Services submitted by McMahon Engineering for Construction Engineering and Staking Services for Phase 1 American Drive Extension for a cost of \$27,500.00.

The Board reviewed a copy of the Agreement for Professional Services submitted by McMahon Engineering for Construction Engineering and Staking Services for Phase 1 American Drive Extension. This agreement has come in considerably lower than first anticipated with a cost of \$27,500.

MOTION:

Motion made by unanimous consent to approve the Agreement for Professional Services submitted by McMahon Engineering for Construction Engineering and Staking Services for Phase 1 American Drive Extension for a cost not to exceed \$27,500.00.

Motion carried.

L. <u>Discussion/Action</u>: Town Board review and consideration of increasing the purchase power of the Administrator to \$5,000.00.

The Board reviewed a copy of the amended Town of Clayton Town Purchasing Procedures Policy.

The Board approved an increase of the purchasing authorization for the Town Administrator on April 7, 2021 from \$1,500 to \$2,500 for routine purchases for the Town. In July, 2021, the Board approved an increase of the purchasing authorization for the Town Department Heads from \$500 to \$1,000.

As prices continue to rise, and the Town's equipment continue to age, the Town Administration and Staff are requesting the Board increase the purchasing authorization for the Town Administrator to reduce the amount of time required to have routine maintenance and repairs done to the equipment.

- Chair Geise noted this has been a contentious issue as things have become more expensive, especially repairs to Town equipment, the current limit of \$2,500.00 is no longer sufficient. Chair Geise noted there are work arounds, but that causes potentially more costly delays as multiple purchase orders need to be issued over multiple days, with Public Works being the most affected by the current limit.
- Administrator Straw cited the example of the new disc golf baskets having to go before the Board multiple times because of the cost.

MOTION:

Motion made by unanimous consent to approve the amended Town of Clayton Town Purchasing Procedures Policy showing the increase of the purchasing power of the Administrator to \$5,000.00.

Motion carried.

M. <u>Discussion/Action</u>: Town Board review and consideration of the Amendment to the Offer to Purchase for Parcel #006-0340-02-01 for \$425,555.00.

The Board reviewed a copy of the Amendment to the Offer to Purchase for Town-owned property on the Northeast corner of the future West American Drive & Eagle Heights, specifically described as Tax ID #006-0340-02-01 in the amount of \$425,555.000.

This item was on the July 20, 2022 Board meeting. During the discussion the Town's Attorney requested the item be tabled until the Attorney had a chance to look at the document. The document is showing the Attorney's amendments to the original Offer to Purchase.

- Chair Geise noted this was part of the land the Town purchased to fight annexation attempts. The land was purchased for between \$27,000 and \$29,000 per acre and will be selling for approximately \$63,000 per acre.
- Dennis Jochman, Town Broker, noted the purchase agreement includes paying full price for the land, a special assessment for W American Dr, and utilities for Eagle Heights.
- Supervisor Grundman questioned if the Town still has more parcels to sell, and Administrator Straw noted there are approximately 80 acres still owned by the Town across several parcels.

MOTION:

Motion made by unanimous consent to approve the Amendment to the Offer to Purchase for Parcel #006-0340-02-01 for \$425,555.00 as presented.

Motion carried.

- Mr. Jochman began recounting to the Board other Town owned parcel related business, and Attorney LaFrombois advised this was not the appropriate time to speak on other Town business, as there is no corresponding agenda item.
- XI. Review of Disbursements
- XII. Review of General Fund Budget Update (Second Town Board meeting of the month)
- XIII. Upcoming Meeting Attendance
 - Plan Commission Comprehensive Plan Meeting August 24, 2022 at 7 pm
- XIV. Board Member Requests for Future Agenda Items
- XV. Adjournment by unanimous consent at 8:08 p.m.

Respectfully Submitted, Kelsey Faust-Kubale, Town Clerk